SPECIFICATIONS OF DFF-3D

GENERAL

TX Frequency 165 kHz Output Power 800 W Minimum Range 3 m Basic Range 5-1200 m

Detection Range 200 m* (Side Beam Best Performance)

300 m* (Main Beam Directly Under Boat) *Depending on bottom, water and installation.

Beam Angle for Triple Beam Sounder 20°-50° from right under

Triple/Single Beam Sounder, Display Mode

Side Scan, Cross Section,

3D Sounder History

INTERFACE

LAN 1 port, Ethernet 10/100Base-TX External KP 1 port (optional external KP kit required)

ENVIRONMENT -15°C to + 55°C Temperature 93% or less at +40°C Relative humidity

IP55 Waterproofing

POWER SUPPLY

DFF-3D 12-24 VDC, 1.4-0.7 A

Rectifier (PR-62, option) 100/110/220/230 VAC, 1 phase,

50/60Hz

Equipment List

Standard

DFF-3D Multi-Beam Sonar B54 Transducer Spare Parts, Installation Materials

Option

External KP Kit

Cable Assembly (2 m/10 m)

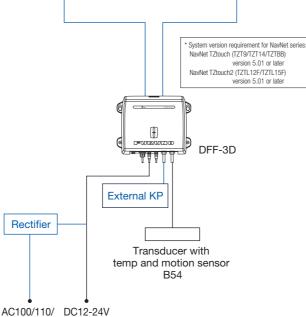
PR-62 Rectifier

INTERCONNECTION DIAGRAM

NAVnet





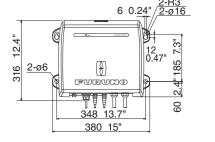


— Standard

Option or Local Supply

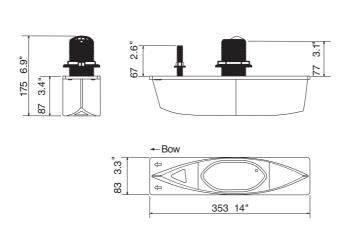
PROCESSOR UNIT

DFF-3D 3.0 kg 6.6 lb



Transducer with Fearing Block 3.2 kg 7 lb

220/230V 1Φ, 50/60 Hz



Beware of similar products

All brand and product names are registered trademarks, trademarks or service marks of their respective holders.

SPECIFICATIONS SUBJECT TO CHANGE WITHOUT NOTICE

FURUNO ELECTRIC CO., LTD.

FURUNO U.S.A., INC.

FURUNO (UK) LIMITED FURUNO FRANCE S.A.S. FURUNO ITALIA S.R.L. Gatteo Mare, Italy www.furuno.it

FURUNO ESPAÑA S.A. FURUNO DANMARK A/S

FURUNO NORGE A/S

FURUNO SVERIGE AB www.furuno.se

FURUNO FINLAND OY

FURUNO POLSKA Sp. Z o.o.

FURUNO EURUS LLC

FURUNO SINGAPORE

FURUNO DEUTSCHLAND GmbH FURUNO SHANGHAI CO., LTD. FURUNO HELLAS S.A.

FURUNO (CYPRUS) LTD


1-A-16123SK Printed in Japan Catalogue No. CA000001064

FURUNO CHINA CO., LTD.

FURUNO

NETWORK MULTI-BEAM SONAR















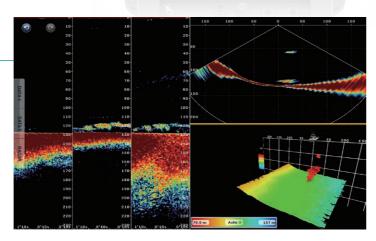




Revolutionary 3D multi-beam sonar utilizing FURUNO's advanced multi-beam technology. Display deep and wide water columns and seabeds in astonishing high definition detail in real time.

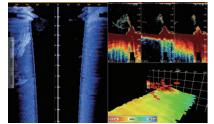
Visibly see the landscape and fish schools at great depths in amazing detail

Turn your NavNet TZtouch or TZtouch2 MFD into a multi-beam sonar that can see 120-degrees port to starboard, allowing you to see the depth and direction fish schools are moving, while displaying the seabed condition in real time.



Depth: 130 m

- ➤ Sidebar detection range is up to 200 m (over 650 feet)* in a 120-degree swath port and starboard direction. *Depending on bottom, water and installation conditions.
- Deep water, main beam penetration directly under the boat is approx. 300 m (over 980 feet)*. * Depending on bottom, water and installation conditions.
- Customize the display according to your needs.



Depending on the situation and preference, a combination of screen modes can be displayed. ▶ The compact transducer allows easy installation.

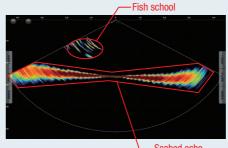


Compact transducer with fairing block

► The built-in motion sensor (standard supply) stabilizes the display to give clear and stable images even under rough sea conditions.

What is multi-beam sonar?

The DFF-3D is an innovative tool for efficient fish location and seabed profile surveying, utilizing new multi-beam technology. Highly detailed images are derived from the combination of an advanced signal processing system and an amazingly compact multi-beam transducer.



Cross Section

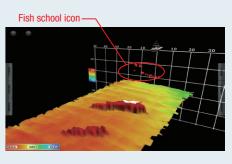
Cross section displays the real-time sea column echo in 120 degrees port and starboard. This mode aids in instantly understanding the distribution of bait fish and the water column condition.

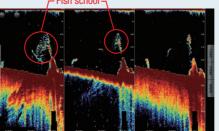




3D Sounder History

The 3D sounder history provides an intuitive and easy to understand 3D image of the seafloor, along with fish school icons. This mode is useful in a variety of situations, such as selecting a fishing hot spot and assessing the seabed condition.

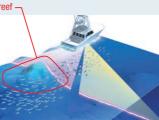




Triple/Single Beam Sounder

A single (directly under boat) or triple direction (middle, left and right) fish finder image are displayed simultaneously. The Triple beam display helps to understand the depth of fish targets and the seabed condition in each direction, as well as the direction the target fish are moving. Each beam angle and beam width are selectable.





Side Scan

Side scan clearly displays the shape of structure as a high definition image in port and starboard direction. It is suitable for searching the seabed and understanding the sea floor structure

