

GPS NAVIGATOR



www.furuno.com

Highly accurate position fixing GPS navigator with clear color LCD

The FURUNO GPS navigator GP-39 provides accurate and reliable position fixing, thanks to a 12-channel GPS receiver combined with integrated SBAS (WAAS/EGNOS/MSAS) technology.

The GP-39 has various display modes (Plotter, Highway, Steering, NAV data, Satellite monitor and 2 usercustomizable modes) on the 4.2" color LCD. Up to 3,000 points of ship track, 10,000 waypoints and 100 routes (each with up to 30 waypoints) can be stored. The waypoint and route data can be exported/imported via a USB flash drive or signal converter.

The GP-39 can be networked with a fish finder, sonar, radar or other navigation equipment for feeding highly accurate navigation data.



GPS NAVIGATOR

- Newly designed GPS core delivers enhanced position fixing accuracy
- 4.2" high-resolution color LCD
- Storage for 3,000 track points, 10,000 waypoints and 100 routes
- SBAS capable for better positioning calculations*

* SBAS is a general term for a GPS navigation system with differential correction by means of geostationary satellites. In the US, it is called WAAS (Wide Area Augmentation System), whereas in Europe and Japan, it is called EGNOS (European Geostationary Navigation Overlay System) and MSAS (MSAT Satellite-based Augmentation System), respectively.

- Share and display position information on networked equipment such as a fish finder, sonar, radar, etc.
- 7 display modes available, including 2 usercustomizable modes
- Waypoint and route data can be exported/imported via a USB flash drive or signal converter
- Multi-language ready : English, French, Spanish, Chinese, Vietnamese, Malay, Indonesian and Thai


Various Displays

The GP-39 can display navigational data in a variety of formats, allowing you to select which data you want displayed.




Steering

Steering information with a bearing scale is shown.




Plotter

The plotter display traces own ship's track and shows position on a 2D map. This mode presents various data and information with graphic symbols and icons.



Satellite Monitor

The satellite monitor display shows the condition of GPS and GEO (SBAS) satellites. Number, bearing and elevation angle of all GPS and GEO satellites (if applicable) in view are displayed.



Highway

3D view of own ship's progress towards the destination (waypoint). This mode is best used for navigation where a straight-line course can be followed.

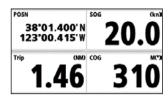


COG (selectable as a user display) COG display shows course over ground in analog format and speed over ground in digital format.



NAV data

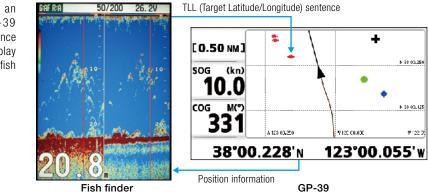
The NAV data display shows receiver status, position in latitude and longitude, speed over ground, course over ground, date and time.



Digital (selectable as a user display) The digital display shows one to four items of digital navigation data. You can select which data you want displayed from various sources, such as Position, COG, SOG, etc.

Interconnection with fish finder/sonar/radar

The GP-39 delivers the position information to an interfaced fish finder or sonar. Also, the GP-39 receives the TLL (Target Latitude/Longitude) sentence from networked fish finders or sonars and can display the received information. This allows you to mark fish school locations easily.



Waypoint and route data transfer

Waypoint, route data and setting information can be exported/imported via a USB flash drive between GP-39 units. The waypoint and route data in GP-32 can be transferred to GP-39 by means of signal converter. You can backup information, or share useful information between vessels.



Easy to mount on/off the bracket

The improved hanger allows the display unit to be mounted or un-mounted easily. The display unit can be carried in the bag (standard supply).



GP-32

SPECIFICATIONS OF **GP-39**

PRODUCT NAME

GPS Navigator

DISPLAY

Screen Size	4.2" color LCD
Effective Display Area	92 (W) x 52 (H) mm
Pixel Number	480 (V) x 272 (H) pixels
Display Mode	Plotter, Highway, Steering, NAV Data,
	Satellite monitor, User Display
	(Digital, Speedometer, COG)
Memory Capacity	3,000 ship's track points
	10,000 waypoints with comments
	100 routes with 30 waypoints/route
Alarm	Arrival and Anchor watch, Cross track error,
	Speed, WAAS (SBAS), Time, Trip

GPS/SBAS (WAAS/EGNOS/MSAS)

Receiver Type GPS: 12 channels parallel, 12 satellites tracking, C/A code, all-in-view SBAS: 2 channels **Receive Frequency** L1 (1575.42 MHz ± 1.023 MHz) Time to First Fix Cold start: 90 seconds approx. Tracking Velocity 1,000 kn

ACCURACY GPS: 10 m (95% of the time, HDOP≤4) WAAS: 3 m (95% of the time, HDOP≤4) MSAS: 7 m (95% of the time, HDOP≤4)

INTERFACE

Ports NMEA0183: 1 port USB: 1 port AAM, APB, BOD, BWC, BWR, DTM, GGA, Output GLL, GSA, GSV, RMB, RMC, VTG, XTE, ZDA RTE, TLL

Input

POWER SUPPLY 12-24 VDC : 0.7-0.3 A

ENVIRONMENT

Temperature Display unit: -15°C to +55°C Antenna unit: -25°C to +70°C Relative humidity 93% or less at +40°C Waterproofing Display unit: IP55 Antenna unit: IP56

EQUIPMENT LIST

Standard

- 1. Display unit GP-391 unit
- 2. Antenna unit GPA-017 with cable 10 m 1 unit
- 3. Plastic bag
- 4. Standard spare parts and installation materials

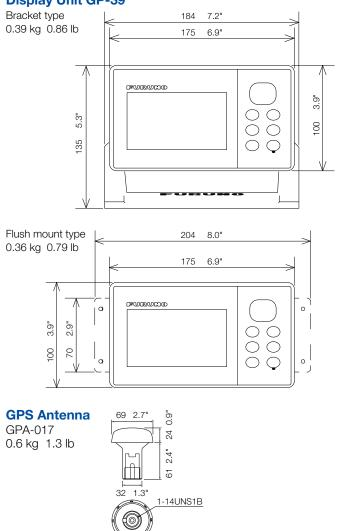
Option

1. Mast mounting kit


Beware of similar products

2. Flush mount kit

Display Unit GP-39



INTERCONNECTION DIAGRAM



SPECIFICATIONS SUBJECT TO CHANGE WITHOUT NOTICE

FURUNO ELECTRIC CO., LTD. Nishinomiya, Hyogo, Japan www.furuno.co FURUNO U.S.A., INC. Camas, Washington, U.S.A. www.furunousa.con FURUNO (UK) LIMITED Havant, Hampshire, U.K. www.furuno.co.uk FURUNO FRANCE S.A.S. Bordeaux-Mérignac, France ww.furuno.fr

FURUNO ITALIA S.R.L. Gatteo Mare, Italy www.furuno.it FURUNO ESPAÑA S.A. Madrid, Spain www.furuno.e FURUNO DANMARK A/S Hvidovre, Denmark www.furuno.dk **FURUNO NORGE A/S** Ålesund, Norway www.furuno.no

FURUNO SVERIGE AB Västra Frölunda, Sweden www.furuno.se FURUNO FINLAND OY Espoo, Finland www.furuno.fi FURUNO POLSKA Sp. Z o.o. Gdynia, Poland www.furuno.pl FURUNO EURUS LLC St. Petersburg, Russian Federation www.furuno.com.ru

FURUNO SINGAPORE PTE LTD Singapore www.rico.com.sg FURUNO DEUTSCHLAND GmbH Rellingen, Germany www.furuno.de FURUNO HELLAS S.A. Piraeus, Greece www.furuno.gr FURUNO (CYPRUS) LTD Limassol, Cyprus www.furuno.com.cy

FURUNO CHINA CO., LTD. Hong Kong FURUNO SHANGHAI CO., LTD. Shanghai, China www.furuno.com/cn

16053SK Printed in Japan Catalogue No. CACD34730AE

All brand and product names are registered trademarks,

trademarks or service marks of their respective holders.