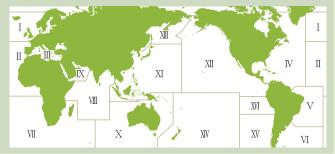
NAVTEX system operation

The world is divided into 16 areas (called Navareas) as shown at right. Each Navarea has multiple NAVTEX stations and each NAVTEX station has an identification code, from "A" to "Z."

The service range of a NAVTEX station is typically 200-400 nautical miles depending on the terrain and station transmit power. A NAVTEX station normally broadcasts every four hours.

There are two channels including international channel, 518 kHz, and local channels, 490 and 4209.5 kHz. International channels broadcast messages in English. On local channels, 490 kHz, is available in the UK, France, etc., using their own languages. 4209.5 kHz is allocated for NAVTEX broadcasts in tropical areas - not widely used at the moment.



SPECIFICATIONS

NAVTEX RECEIVER

Receiving Frequency Mode of Reception

2 uV e.m.f. (50 ohms), 4% error rate

Sensitivity Input Protection Withstands 30 Vrms for 15 min or more (w/ preamp unit) 1 nW or less

518 kHz and 490 or 4209.5 kHz

Spurious Emission Message Category

: Navigation warning B: Meteorological warning

D : Search and rescue information/ piracy

and armed robbery

Meteorological forecast

Pilot message

G: AIS

: Loran-C message

reserved presently not used SATNAV message

K : Other electronic navigational aid and system message

L: Navigational warning (additional)
M to Y: Reserved - presently not used
V: Notice to Fishermen (US only)

5" monochrome LCD, 76 x 100 mm

NX-7H: H-field antenna with preamp

50 ohms +8 V to +9 V (thru co-ax cable)

Z: QRU (no message on hand)

240(H) x 320(V) Message, List, NAV Data

200 x 2 channels

32 characters/line

NX-700E

(Display only)

48 mm 24 x 12 dot

DISPLAY Screen Size

Resolution Display Modes ID Storage

200 messages x 2 channels (100,000 characters x 2 channels) Message Storage PRINTER SECTION (for NX-700A) Line thermal head printing system
Thermal paper (58 mm x 30 m)

INTERCONNECTION DIAGRAM

Printing System Printing Paper

Printing Width Character Format Dot Pitch Number of Characters

Print Speed **ANTENNA UNIT**

Antenna Type Output Impedance Power Supply

Display Unit

(Display with printer)

3 m, 5/10/15 m (option)

Power Supply Unit PR-240-CE

NX-700A

Output

Alarm

Printer

INTERFACE IEC61162-1/-2 navigational data from INS, GPS GGA, GLL, RMC, ZĎA, ACK, GNS, VHW, VTG, VBW, NRM, CRO

VHW, VTG, ZDA

IEC61162-1/-2 message data for INS, PC NRX, ALR, NRM

Normal close, contact closure signal(floating, max 80mA, 50V)

RS-232C(NX-700B only)

POWER SUPPLY

12-24 VDC, 1.5-0.8 A 12-24 VDC, 0.7-0.4 A NX-700A: NX-700B:

ENVIRONMENT(fully complied with IEC 60945 3rd/4th ed.)

Temperature

Antenna Unit: -25°C to +70°C(-13°F to +158°F)
Receiver, Display Unit: -15°C to +55°C(5°F to +131°F) Waterproofing

Antenna Unit IP66 IP20 Receiver Unit Display Unit:

IP20 NX-700A NX-700B IP25(front panel)

EQUIPMENT LIST

Standard

1 Receiver Unit NX-7001

1 unit 1 unit 1 unit

Antenna Unit NX-7H
Display Unit with Bracket (Specify when ordering) NX-700A: Display with Printer, NX-700B: Display only 4. Installation Materials and Spare Parts 1 set

Option

Antenna Mounting Base Pipe mount: CP20-01111 Deck mount: 13-QA330 Handrail mount 13-RC5160

Offset bracket: 13-QA310 Cable for Antenna 3D2V,10/20/30/40/50 m; RG10U, 30/40/50 m

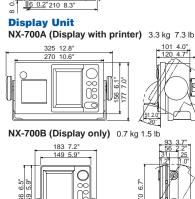
 Flush Mount Kit for Display Unit for NX-700A: OP08-19 for NX-700B: OP08-20

5. Power Supply Unit PR-240-CE Thermal Paper for NX-700A

3. Cable for Display Unit

Receiver Unit NX-7001 2.0 kg 4.4 lb 210 8.3"

Antenna Unit NX-7H 0.6 kg 1.3 lb



275 10.8"

TRADE MARK REGISTERED MARCA REGISTRADA SPECIFICATIONS SUBJECT TO CHANGE WITHOUT NOTICE

FURUNO U.S.A., INC. Camas, Washington, U.S.A. Phone: +1 360-834-9300

12-24 VDC

FURUNO (UK) LIMITED

FURUNO FRANCE S.A. Bordeaux-Mérignac, France Phone: +33 5 56 13 48 00 Fax: +33 5 56 13 48 01

Madrid, Spain Phone: +34 91-725-90-88 Fax: +34 91-725-98-97

100/110/115/

200/220/230 VAC

SAR Alert

RS-232C^{*}

EC61162-1/-2 input

IEC61162-1/-2 output

FURUNO DANMARK AS Phone: +45 36 77 45 00 Fax: +45 36 77 45 01

FURUNO NORGE A/S

FURUNO ESPAÑA S.A. **FURUNO SVERIGE AB**

> **FURUNO FINLAND OY** Espoo, Finland Phone: +358 9 4355 670 Fax: +358 9 4355 6710

Antenna Unit NX-7H

10/20/30/40/50 m

100 m max

100 m max

100 m max

15 m max

Alarm system

INS

Printer

*NX-700B only Option or

FURUNO POLSKA Sp. Z o.o. Gdynia, Poland Phone: +48 58 669 02 20 Fax: +48 58 669 02 21

Rellingen, Germany Phone: +49 4101 838 0 Fax: +49 4101 838 111 LLC "FURUNO EURUS" St. Petersburg, Russian Fe Phone: +7 812 767 15 92 Fax: +7 812 766 55 52

PRINTED WITH 0609 FURUNO DEUTSCHLAND GmbH

FURUNO



Message display with printer

NX-700A

Message displav unit

NX-700B











Fax: +81 (0)798 65-4200, 66-4622 URL: www.furuno.co.jp

Catalogue No. FX-619b

TRADE MARK REGISTERED MARCA REGISTRADA

Approved



Enhances the navigation efficiency and safety by watching NAVTEX messages broadcasted on both international and local channels

FURUNO NX-700 is a dual-channel NAVTEX receiver for SOLAS ships complying with the new NAVTEX performance standard MSC.148(77).

The NX-700 can receives two channels simultaneously. One is set for 518 kHz to receive international NAVTEX messages and another is selectable from 490 or 4209.5 kHz for domestic or local NAVTEX messages. These messages include a variety of safety information such as Navigational Warnings, Meteorological Warnings, Search and Rescue (SAR) information and other information for ships sailing within the reach of each service station's coverage. The broadcast station can be selected automatically according to own ship position when the NX-700 is connected with GPS or EPFS.

Every incoming message is stored in non-volatile memory and is displayed on the clear 5" silver bright LCD. Three different font sizes are available and one of them can be selected on menu.

The NX-700A consists of a receiver, display with printer and antenna units. The NX-700B has a low profile, stylish display without a printer, receiver and antenna units. The compact umbrella type antenna requires no grounding because it is H-field antenna. In addition, the antenna incorporates a high-performance preamp within the compact body, which gives reliable and uninterrupted reception without an extra whip antenna.



NX-700A (Display with printer)

Dual-channel NAVTEX Receiver **NX-700A/B**

- Fully meets new IMO resolution MSC.148(77), IEC 61097-6 Ed.2
- Dual channel reception, 518 kHz and either 490 or 4209.5 kHz, simultaneously
- Incorporates a printing device(NX-700A) or a dedicated display device with printer output(NX-700B)
- 200 message of average length 500 characters can be stored in non-volatile memory
- Incorporates a preamp within a lightweight, compact antenna for reliable, uninterrupted reception
- Display messages on a clear 5" silver bright LCD
- Low power consumption
- NAV data display acts as NMEA repeater for GPS or instruments





Receiver Unit

Antenna Unit

Operators can print out important messages by pressing a dedicated "PRINT" button.

Message inbox

_	Juc			SL 2 1	e men	1	
	MESS				400	MESS	GES
153	HA58	APR	11	13:58		m	NEW
152	JB83	APR	11	13:56		(II)	RIA!
151	VA05	APR	11	04:33		(II)	
150	VA04	APR	11	13:56 04:33 04:32 04:31		(1)	
149	VD32	APR	11	04:31		Y STATE	3
148	KB80	APR	11	02:42		(II)	
147	JAS6	APR	11	02:34		æ	
				02:31		(II)	
				02:28		æ	
				02:27		m	
143	HA30	APR	11	02:19		(1)	
142	HA03	APR	11	02:18		(II)	
	APR 1	1 20	05	14	:20	:07	
34° 44, 974′ N 134° 54, 969′ E							
50G O. O kt COG 225. 0							
[A][T]SCROLL [4][F]CHANGE FREO [MENU]MENU [ENT]SHOW MESSAGE							
[LIST]LIST MENU [PRINT]PRINT MENU							

Guide for key controls

Status icons Message icons

All received messages with a selected channel information are sorted by order of time in the message inbox. Operators can easily know the status of each message from the message ID and icons. When receiving SAR information, NX-700 notifies of the incoming messages by audible alarm. For quick viewing, operators can pick up messages they are interested in and display them by using the sort function.

NavData window

Message format

Start code

(svnc)

NNNN

ZCZC b1 b2 b3 b4

main message

⊢Message ID ¬

Essential navigational data is clearly displayed at the bottom of display when connected with a positioning equipment.

Status icon						
MI	Shows that an International frequency (518 kHz) message has not been read.					

Shows that a Local frequency message has not been read L1: 490 kHz, L2: 4209.5 kHz

Displayed while the NAVTEX is receiving International frequency (518 kHz).

L1 : 490 kHz. L2: 4209.5 kHz Displayed when the battery voltage is low.

(no paper, not connected to the printer, etc.)

■ While printing.

Message icon

	•			
NEW	Displayed when message has not been read ye			
SAR	Displayed when message type D (SAR) is received.			
Ш	Displayed when message type A. B or L (Warning) is received.			

₽ Protected message


Message display

518
VD32 STED ERROR RATE= 0.
APR 11 04:31 ¥ 146/1
ZCZC VD32
100330 UTC APR 05
KOREA NAVTEX//TAEAN C.G.
SOURCE//ROUTINE : COMMUNICATION
INTERRUPTION/
COMMUNICATION WITH F/V BUYEONG(2)
TON, TAEAN REGISTRY, 10 CREM)
HAS BEEN INTERRUPTING SINCE LAST
CONTACT WITH HER AT 020900 UTC
APR. IN 36-47N, 125-18E, WEST
COAST. ALL VESSELS ARE REQUESTED
TO MAKE A SEARCH FOR THE VESSEL
AND REPORT ANY INFORMATION TO
TAEAN C. G. (TEL:+82-41-675-0112,
K. C. B TELEX K24920).
DISTANCE 484. Bom
[◄] NEW [►] OLD
[←]NEW [►]OLD [MENU]MENU [ENT]SHOW LIST
[LIST]LIST MENU (PRINT) PRINT MEN

Distance window

Shows distance from own ship to a position of event, which is mentioned in message. This enables swift understanding of whether the position is nearby own ship or not.

▶ Fonts



Three font sizes are available for convenience of the operation.

Type of message (category)

Serial number

Station ID

Main message

Termination code

"00":Emergency message

	3 (3)			
Α	Navigational warning		reserved presently not used	
В	Meteorological warning	7	SATNAV message	
С	Ice report	K	Other electronic navigational aid	
D	Search and rescue information/		system message	
	piracy and armed robbery	L	Navigational warning (additional)	
Е	Meteorological forecast	M to U	Reserve-presently not used	
F	Pilot message	٧	Notice to Fishermen (U. S. only)	
G	AIS	W to Y	Reserve-presently not used	
Н	LORAN-C message	Z	QRU (no message on hand)	